

### **WELCOME**

## Sterling Highway MP 45-60

Public Open House, October 2019











- Introductions
- Project overview
- Project approach
- Design begins
  - East end MP ~45-46.5
  - West end MP ~56-58
- Next Steps



#### Introductions - who can I talk to?



T.S. Department of Transportation

Federal Highway Administration



#### DOT&PF

Sean Holland, Project Manager Jonathan Tymick, Project Manager



FDR

#### **Public and Agency Outreach**

Mark Dalton, Agency Outreach Katherine Wood, Public Outreach



**FD3** 





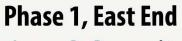






Phase 1, West End

Matt Stone Irene Turletes



Lance DeBernardi Ryan Goentzel Phases 3-5

Steve Noble Kelly Kilpatrick

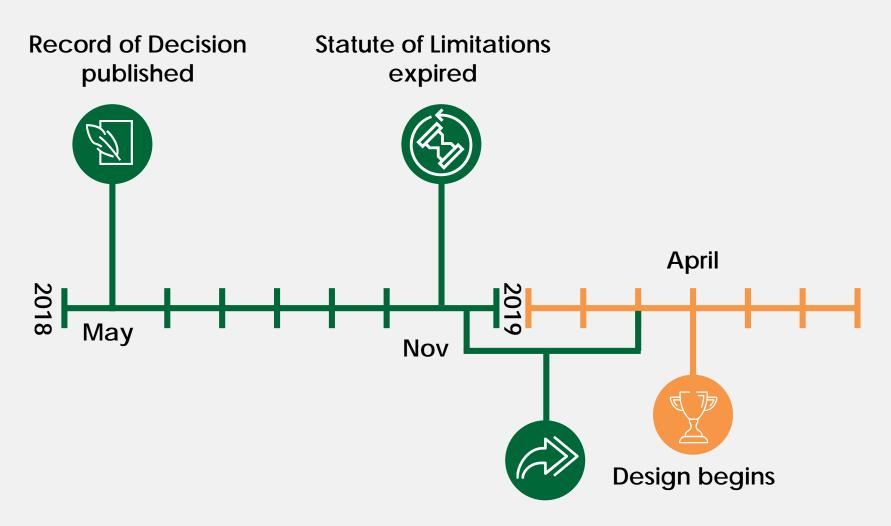




### What's happened since the ROD?

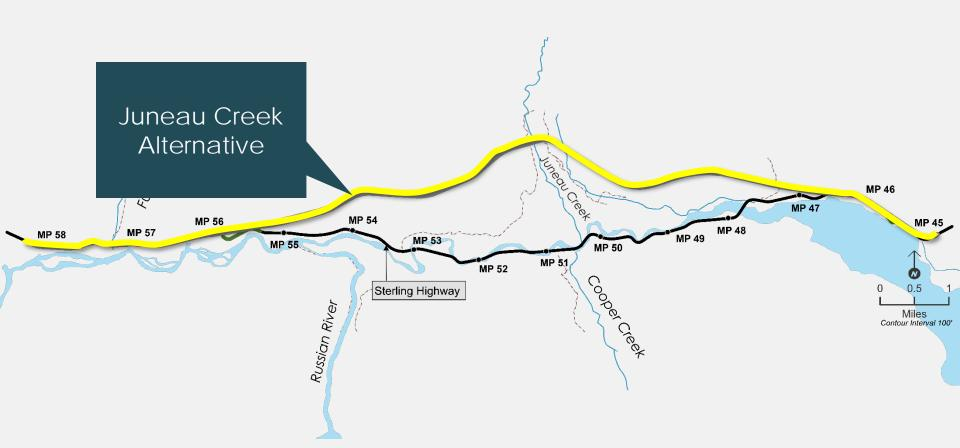


Federal Highway Administration



DOT&PF determines delivery methods

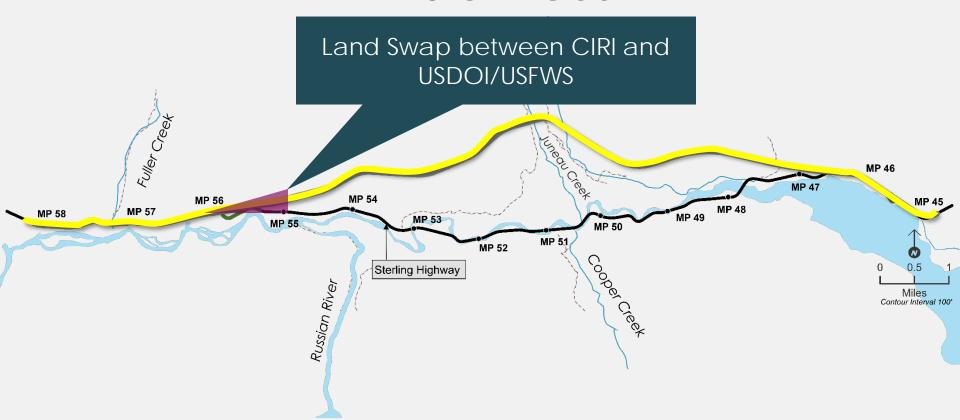
## Juneau Creek







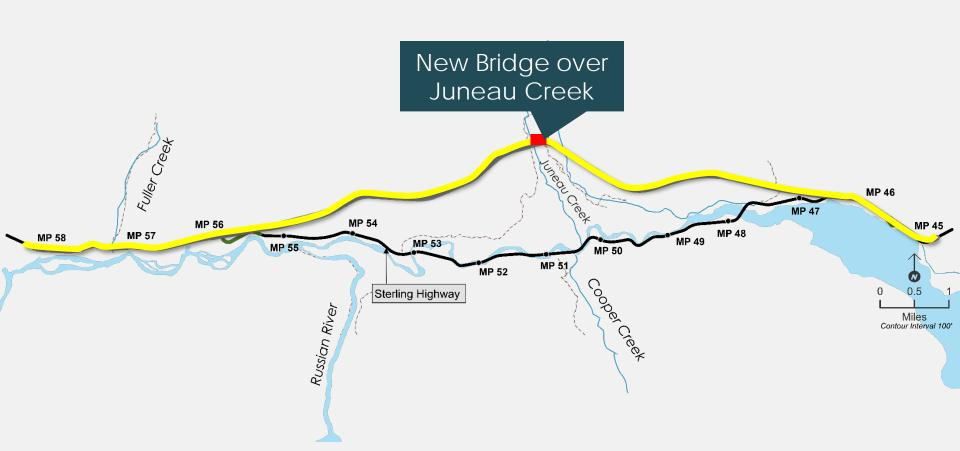
#### Wilderness







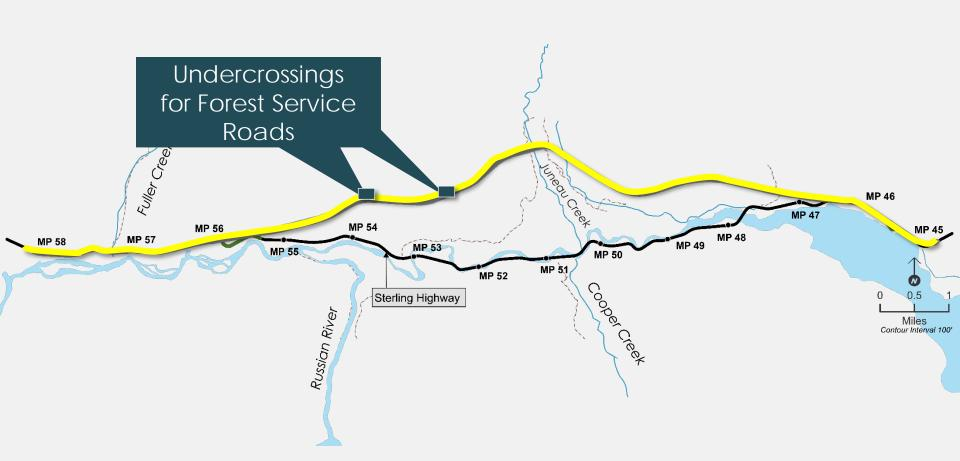
Federal Highway Administration







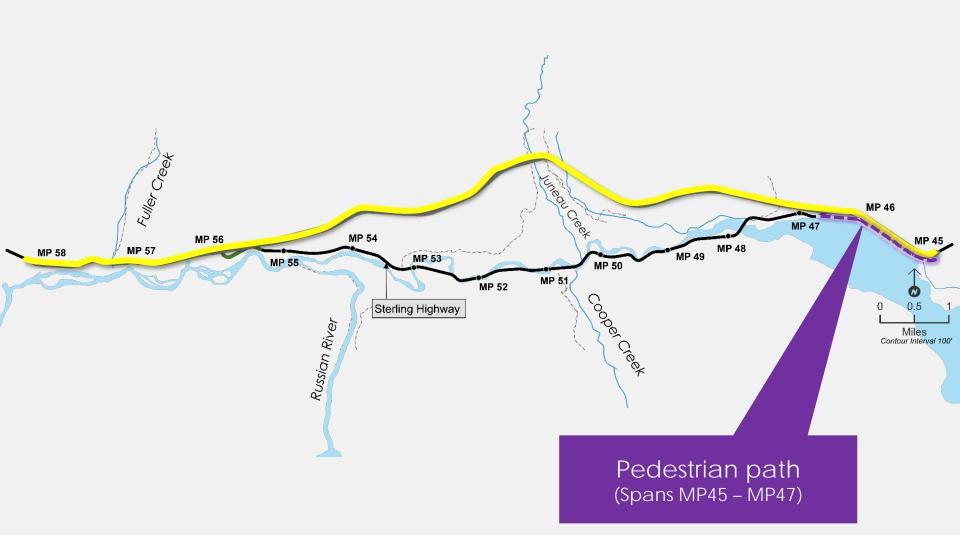
Federal Highway Administration







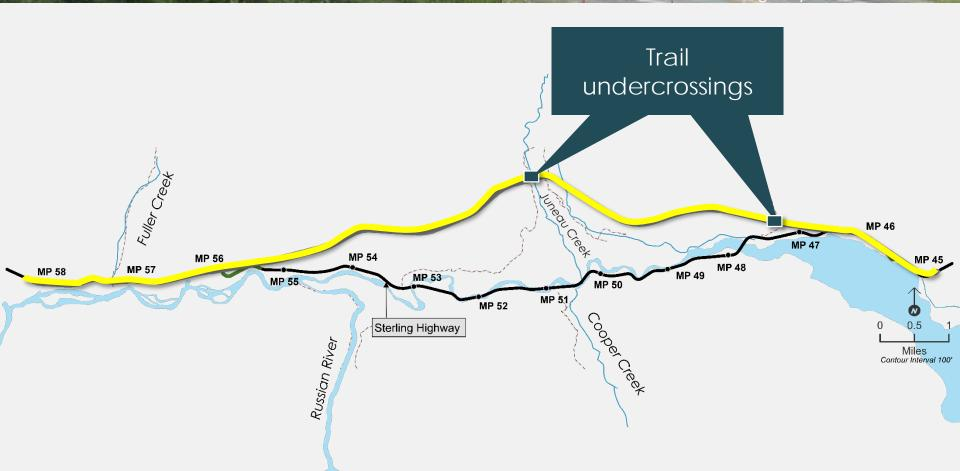






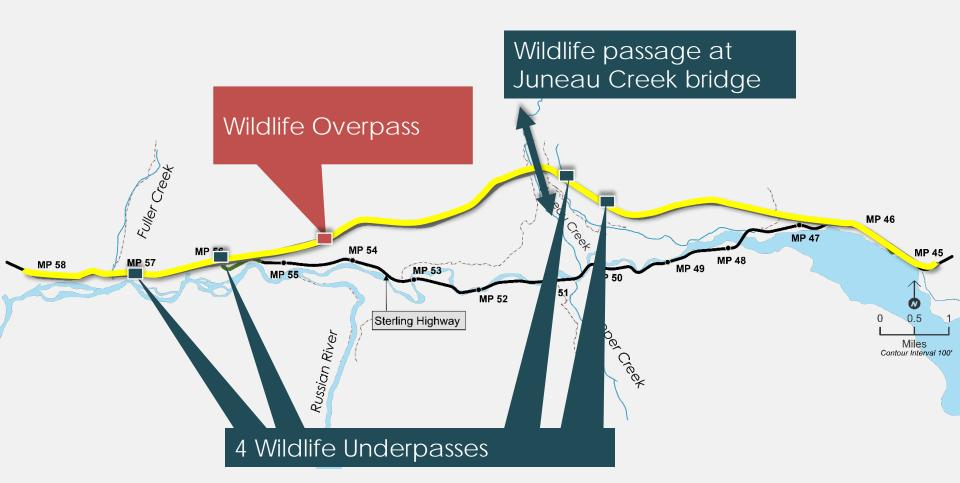


Federal Highway Administration



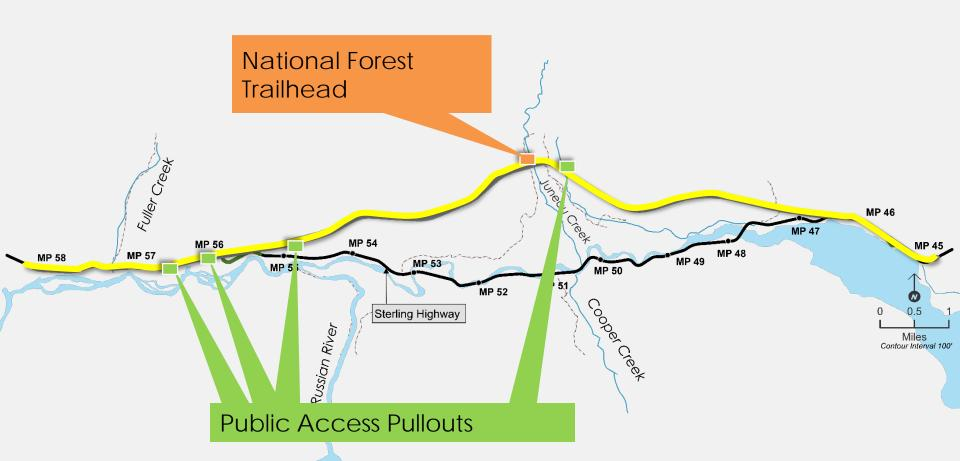
















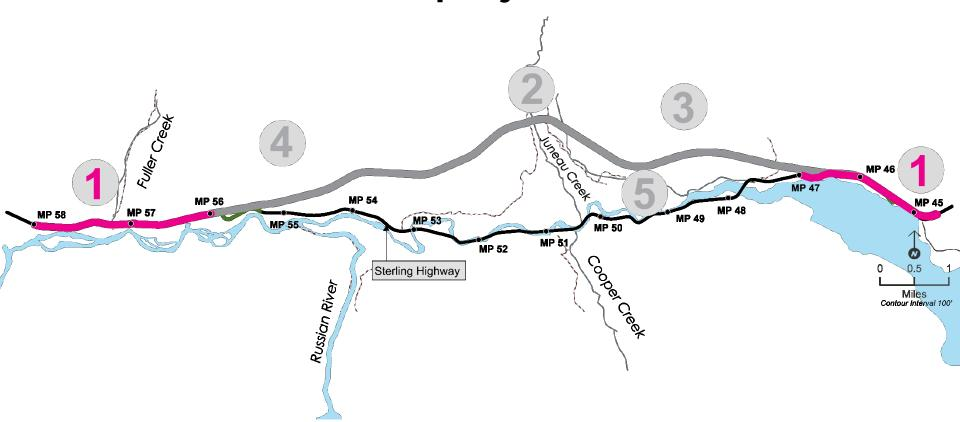






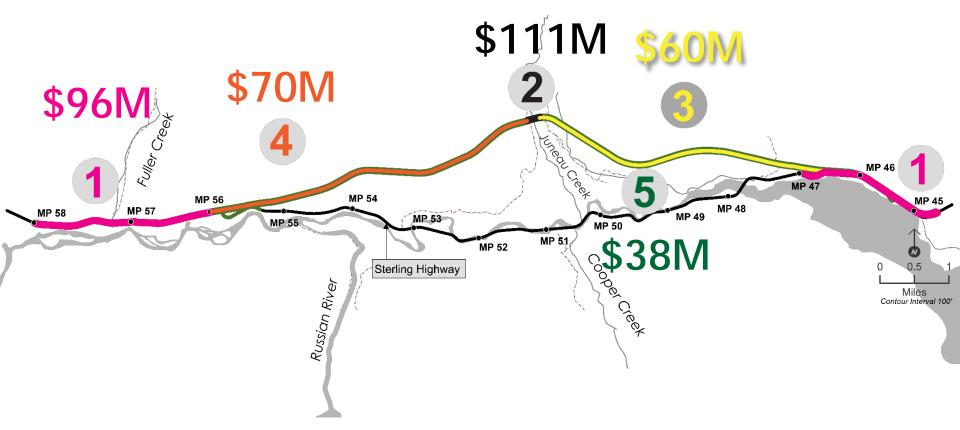
#### **Construction Phasing**

#### How much does the project cost? \$375M





#### How much does the project cost? \$375M



For more information, see Final EIS, Appendix H, Financial Plan



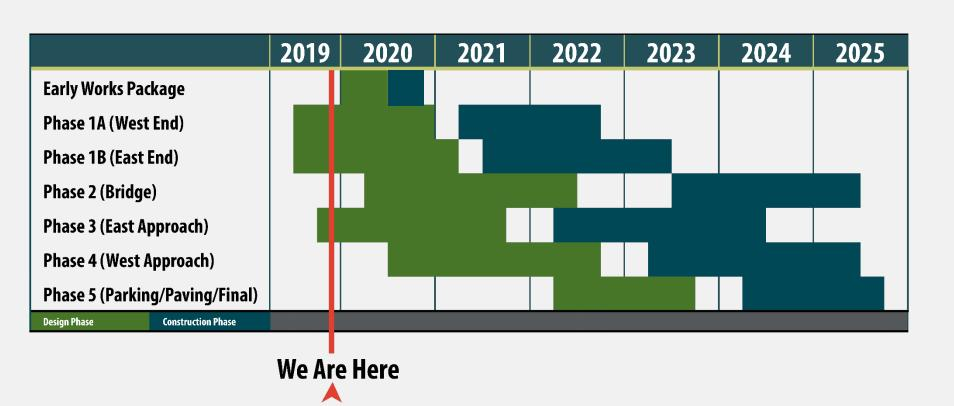
# Is the funding in place?

- DOT&PF currently has \$21M in hand to fund preconstruction activities.
- The remaining funding is included in the STIP (State Transportation Improvement Plan), at approximately \$60M per year from FFY2019 FFY2025.
- Federal funds = 90%; state match = 10%



**\$M** 

## Project Schedule







## Design Phase 1 Update



#### April 2019, Phase 1 work:



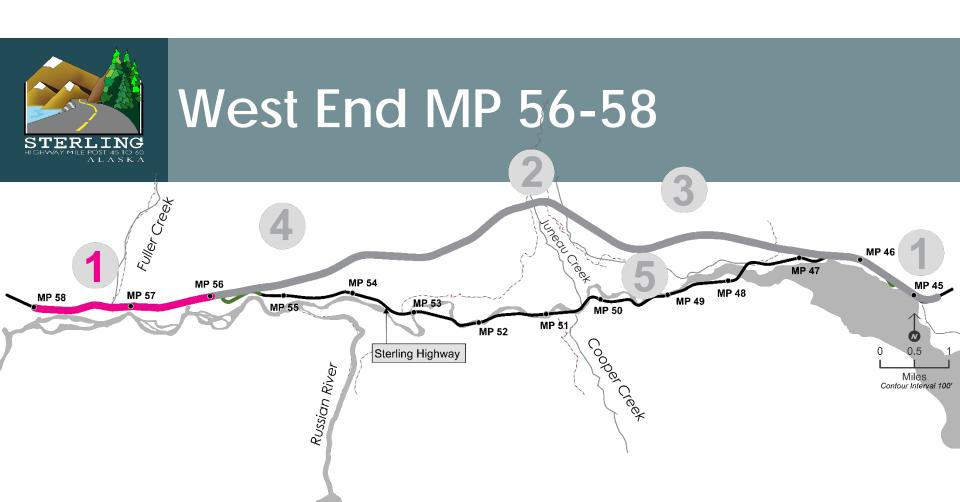








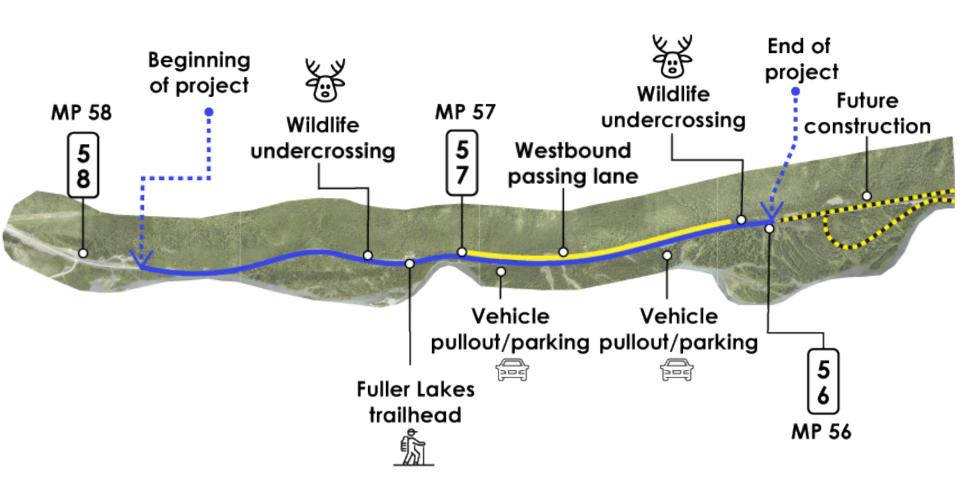
- Improve the on-alignment segments first
  - Adding passing lanes/opportunity
  - Widening lanes and shoulders
  - Straightening
- Setting up the highway for the future connection (Phase 3, 4, 5)
- Minimize re-work





## West End Design MP 56-58








## West End Intersection






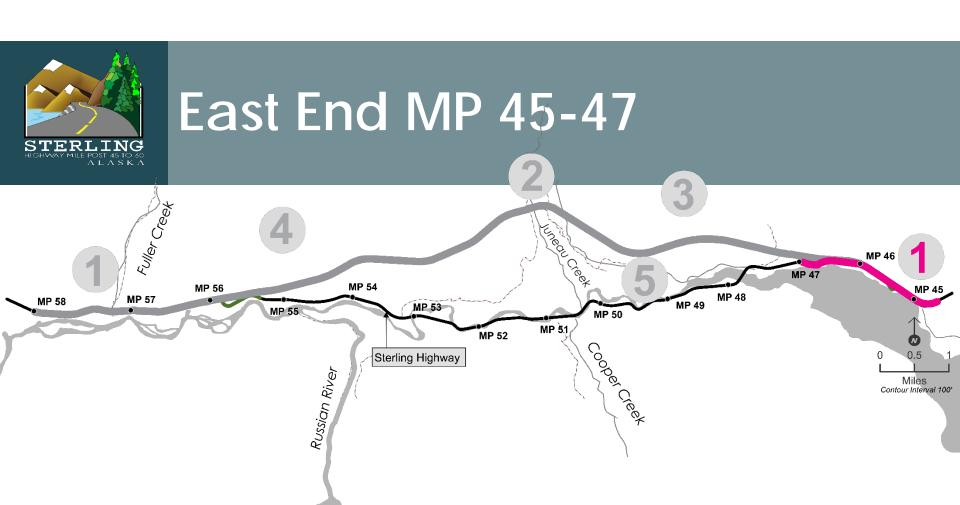




# WildlifeUndercrossings

- MP 57.3 and 56.1

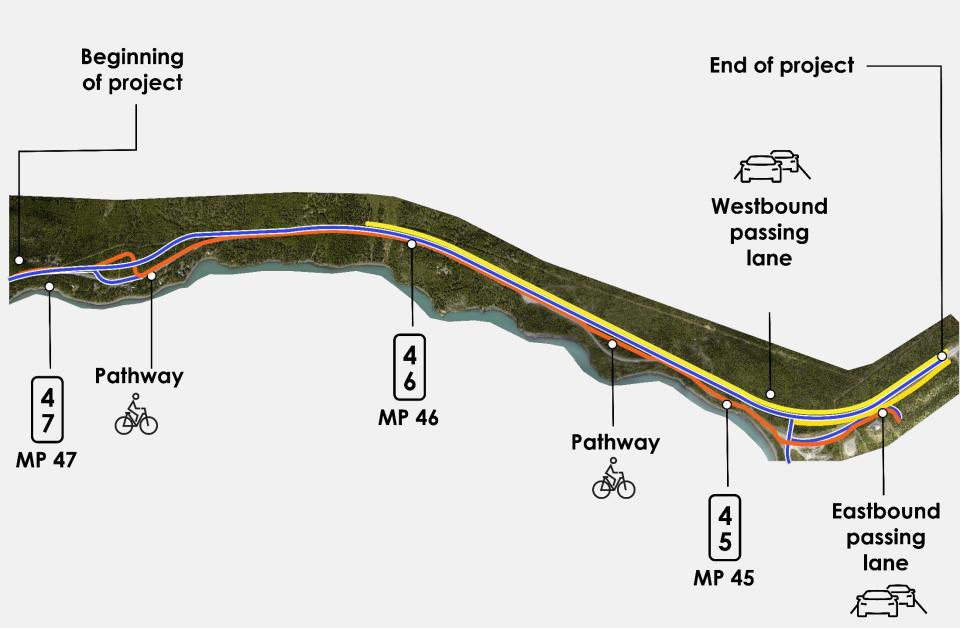






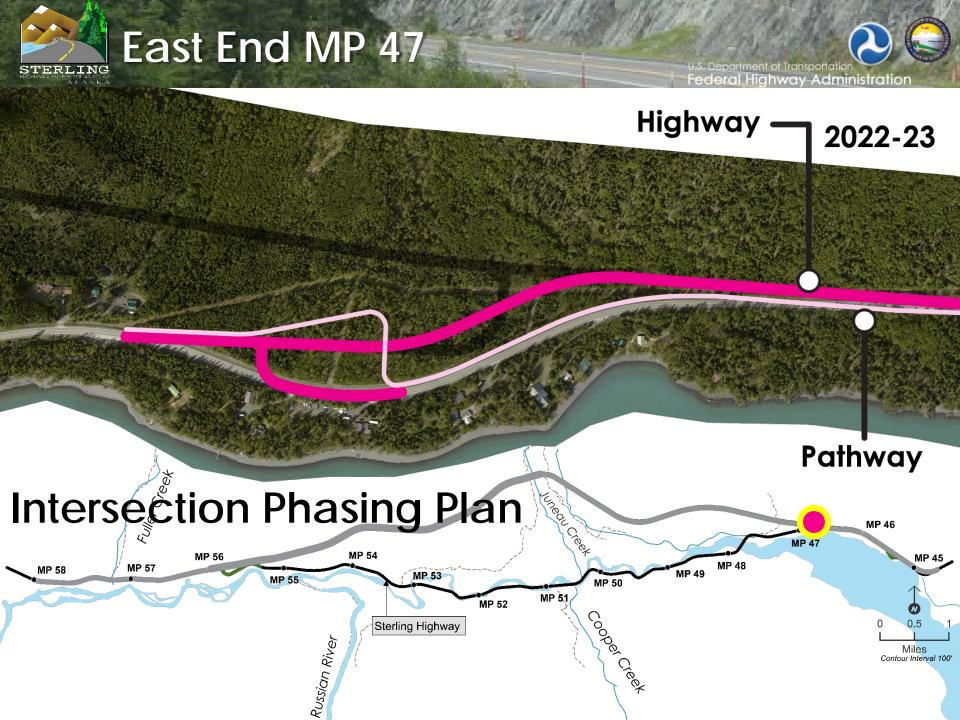
## East End - MP 45-47





## East End MP 47

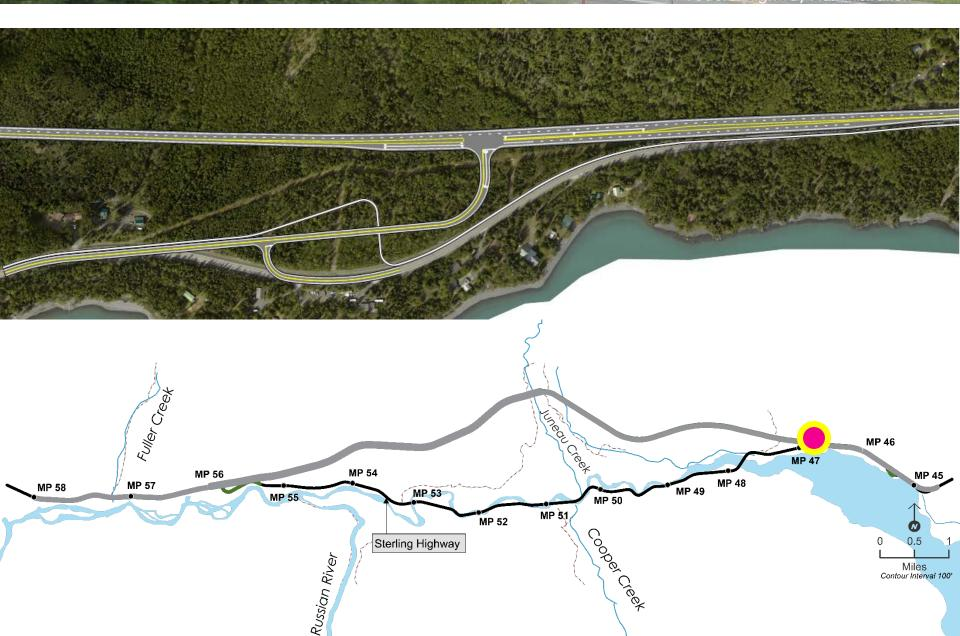






## **East End MP 47 Intersection**











#### Next meetings

- February 2020
- Quarterly meetings



#### **Next Steps**

#### S. Department of Transportation Federal Highway Administration

#### Phase 1 Design

- 65% complete drawings
  - Drainage, driveways, wildlife crossings, retaining wall details

#### Phase 2-5 Design

- 2019
  - Complete survey
  - Select CM/GC (Construction Manager/General Contractor)
- 2020
  - Begin highway design

#### **Construction 2020** (April - October)

Partially clear corridor and construct access for geotechnical study.



# How can comments affect design? (2)

- Design must stay within the boundaries of the EIS.
- We may be able to refine:
  - connections to properties/driveways,
  - pullouts,
  - details of Resurrection Pass Trailhead,
  - pathway details, and
  - minor shifts to alignment.



### Ways to Reach Us

partment of Transportati

- Send an email to sterlinghwy@hdrinc.com
- Fill out a comment sheet
- Visit the website www.sterlinghighway.net
- I have a property near the highway. Will my property be affected?
  - Reach out to Katherine Wood to set up a teleconference/online meeting with the engineers to go over details





- Is this a new alignment?
- Can we move the start of the new alignment back to MP 45?
- Can we add a bike path along the new alignment?
- What is the DNR's public notice for the project ROW?



# Questions?